

Update for

South West Association of Drainage Authorities May 2023

David Mitchell Somerset Rivers Authority



Somerset Unitary Authority

1 Board Member Each





Wessex Regional Flood & Coastal Committee

4 Board Members

SOMERSET DRAINAGE BOARDS CONSORTIUM INCORPORATING THE AXE BRUE AND PARRETT DRAINAGE BOARD



6 Board Members



TBC



SRA Funded Projects

River Sowy – King's Sedgemoor Drain

- Environment Agency led
- Channel enhancements & Mitigations
- Increase capacity 17 to 21 cumecs
- Various challenges since summer 2022
- Cost pressures
- Phase One largely complete
- However, 1.7km of KSD left bank incomplete
- March Board decision to pause and explore options
- Work on outfalls continues





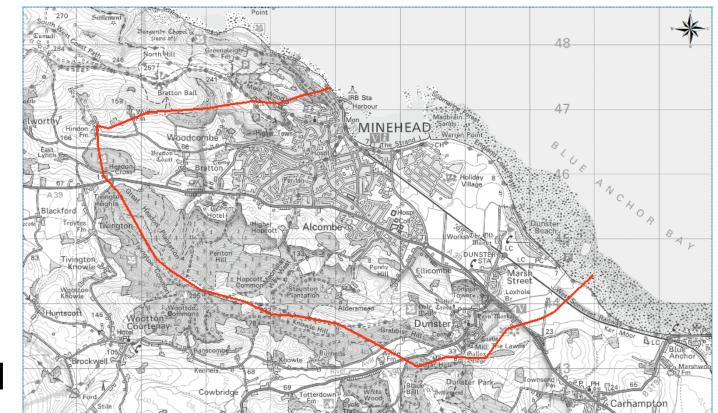
Maintenance Dredging

- January 2023
- 3.75 km
- 150 hours
- 37,000 m³ of silt dispersed
- Delivered by Parrett IDB
- 5th year



Minehead 25 Year Action Plan

- Risks identified
- Multi-agency approach
- Catchment Approach
- Future resilience
- 2D model produced
- Measures identified
- Report soon!
- Wessex Water & LLFA led



'This is a once in a generation opportunity to understand and take action to manage flood risk within Minehead to support the aspirations of the community for housing, tourism, recreation, economic growth, and regeneration.'

Sustainable Urban Drainage Inspections




Attenuation Basin - looking west (towards Combined Headwall inlet/outlet)

- Surface water flood risk
- Somerset ahead of the game
- Undertaken by Somerset Council

- 48 Sites inspected
- Compliance Checks
- 16 Separate Criteria
- Run-off management





Asset tag - damaged

Flow Control Device (Ihs) & Penstock valve (rhs)

Langport Flow Station

- Joint funded by the SRA and the Environment Agency
- Measuring flow down the Parrett from a catchment of 770 sq/km
- More data to aid in decision making during times of flood
- Construction in progress





Environmental Land Management T&Ts

- DEFRA water storage test and trial
- 2 Moor Association Areas

• Currymoor

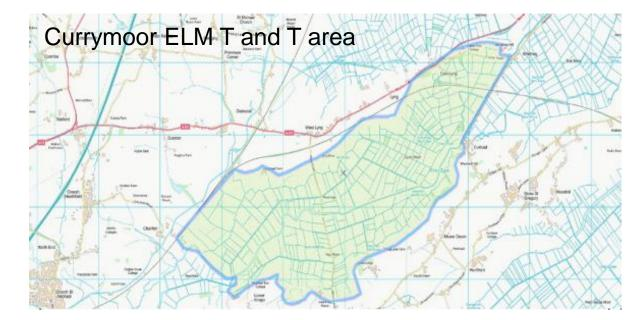
- 418,000m of water stored
- 31cms
- Held for 6 days

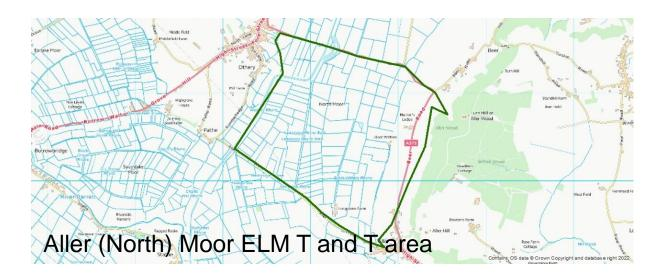
Allermoor

- Moor association Support
- Terms and Conditions Signed
- Storage trial could not proceed due to weather conditions

Payments made up of

- Participation
- Storage
- Collaboration
- Delivered by FWAG SW
- Lessons Learned to inform DEFRA
- Not universally supported
- SRA Board considering in June







2023-24 Enhanced Programme

LASS TILL

Workstream	Value	% of
	(£000s)	Total
Dredging and River Management	£950	44%
Land Management	£580	27%
Urban Water Management	£100	5%
Resilient Infrastructure	£375	18%
Building Local Resilience	£130	6%
	£2,135	100%

Project fille
Somerset Enhanced Maintenance: Drain Jetting.
Somerset Enhanced Maintenance: Gully Emptying
Adaptations and Associations on the Somerset Levels &
Moors
Bridgwater Tidal Barrier
Building Local Resilience across Somerset
Desilting Structures
Hills to Levels – Somerset Land Management and Natural
Flood Management (NFM)
Chard Urban Run-off
Enhanced maintenance and restoration works in Mendip
River Parrett Maintenance Dredging and silt monitoring
SUDS inspections, mapping and monitoring
Tonedale Feasibility Study



Thank you!

www.somersetriversauthority.org.uk

sra@somerset.gov.uk